# UNSTABLE BED AND BANKS OF THE DANUBE RIVER AT THE "APATIN" SECTOR

#### THREAT TO THE LOCAL COMMUNITIES, PROTECTED AREAS, AND WATER TRANSPORT ALONG THE DANUBE CORRIDOR





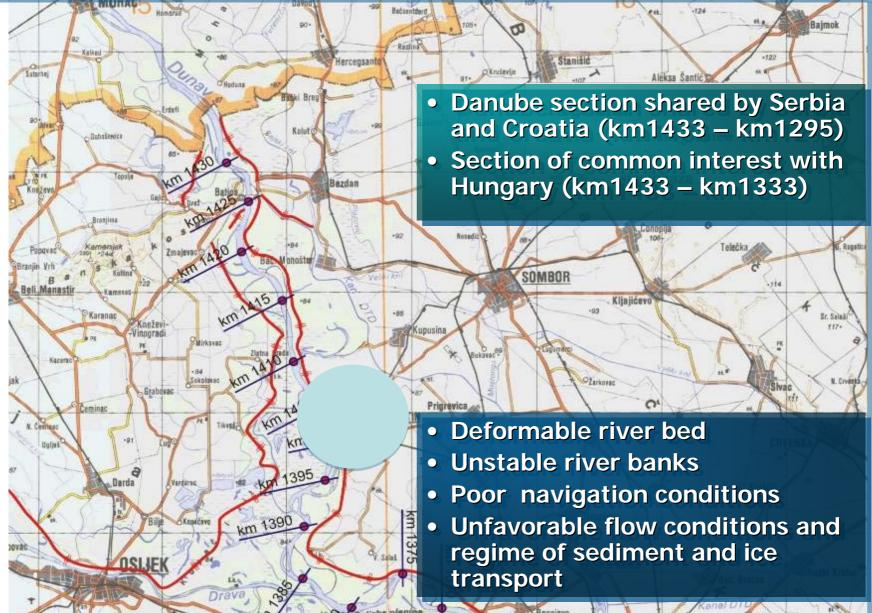
Mirko Maksimović Inland waterways maintenance and development agency PLOVPUT



Prof dr Miodrag Jovanović University of Belgrade Faculty of Civil Engineering

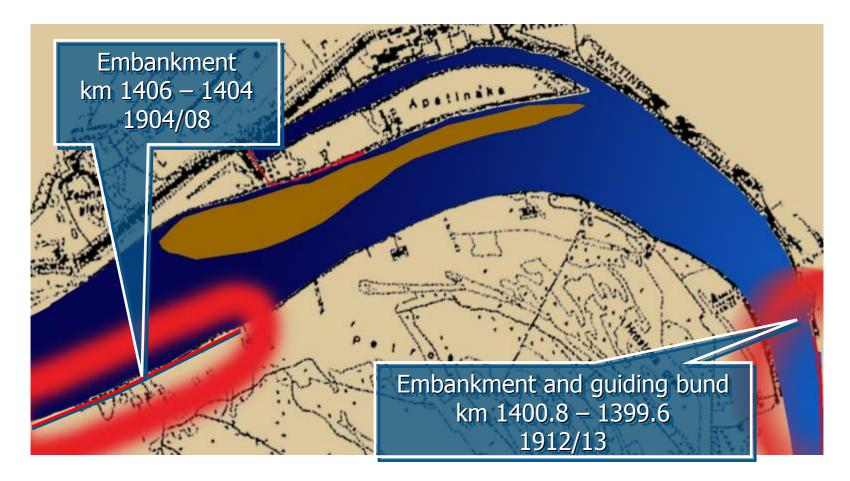
Dr Marina Babić Mladenović Institute for Development of Water Resources "Jaroslav Cerni" - Belgrade

#### SECTOR APATIN

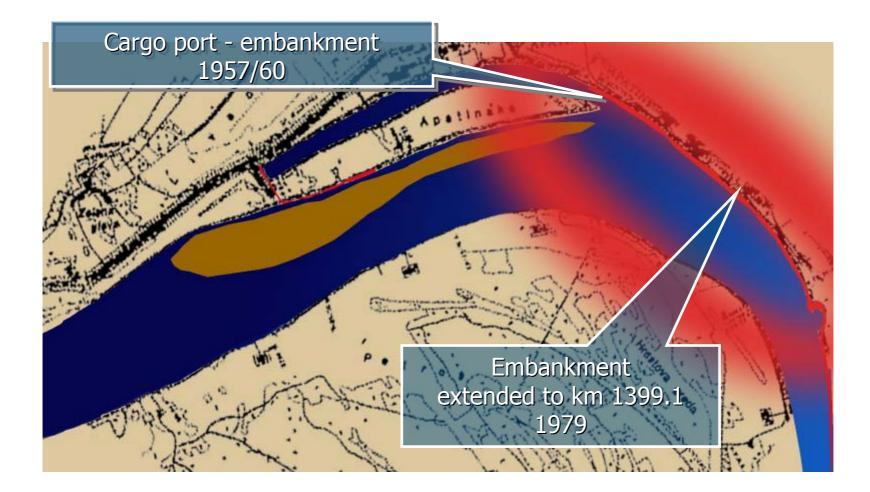


#### **PREVIOUS RIVER TRAINING WORKS**

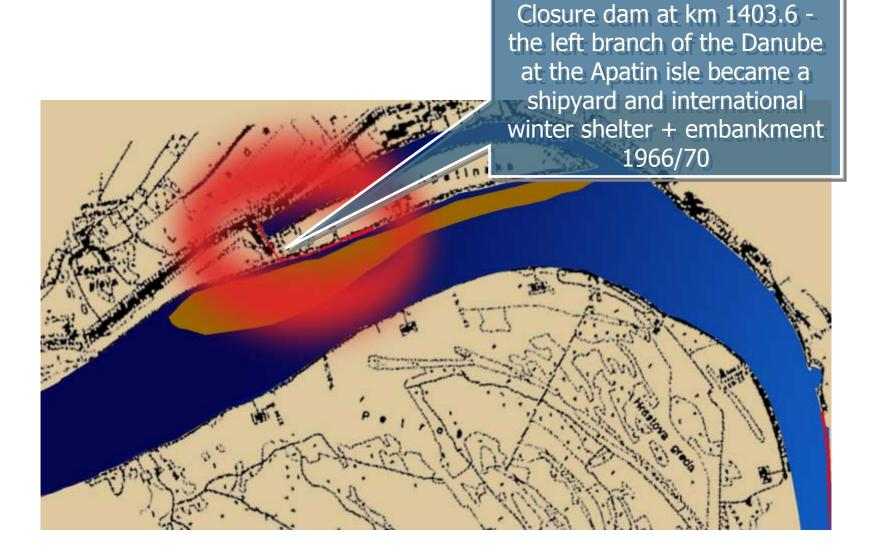
- Monitoring of the riverbed changes XIX century
- First training works begining of XX century



#### **PREVIOUS RIVER TRAINING WORKS**

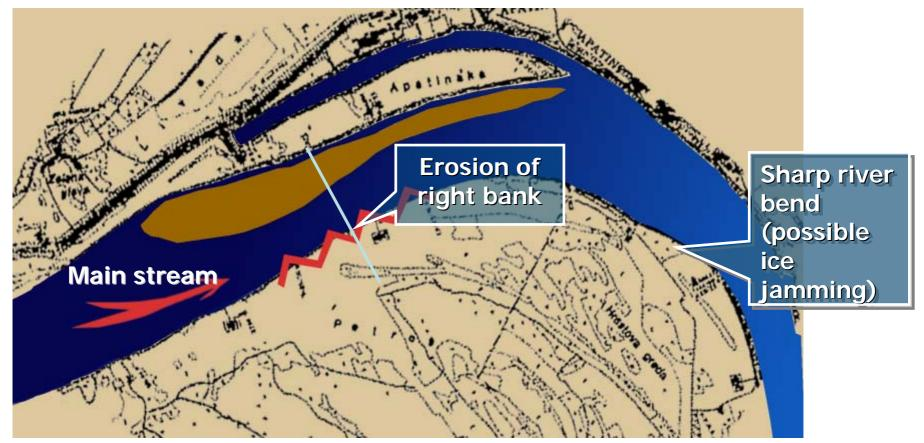


#### **PREVIOUS RIVER TRAINING WORKS**



#### **RIVER BED DEVELOPMENT BEFORE 2002**

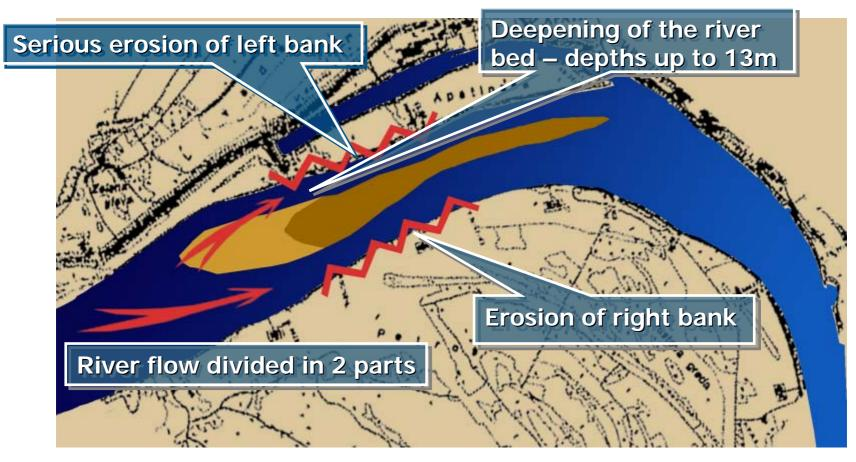
#### SERBIA



CROATIA

#### **RIVER BED DEVELOPMENT DURING FLOOD 2002**

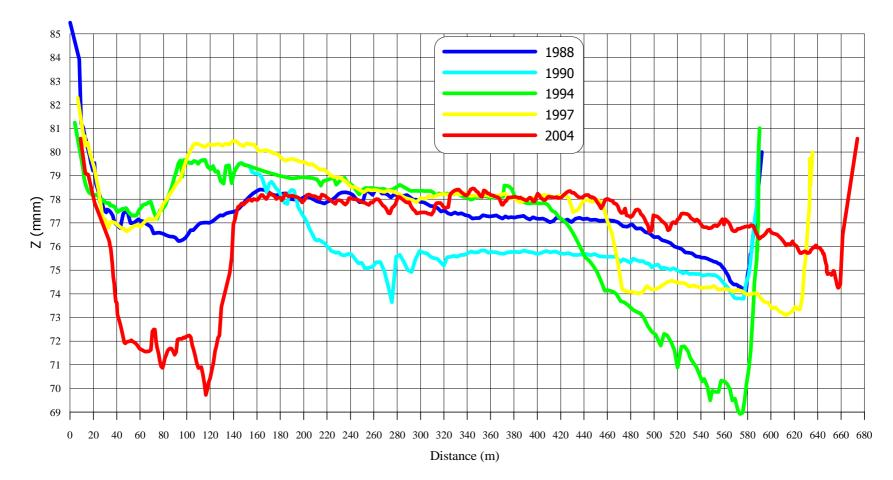
#### **SERBIA**



CROATIA

#### **EVOLUTION OF A CHARACTERISTIC CROSS-SECTION**

#### EP 24/1



#### LOCAL PROTECTION OF LEFT BANK (SERBIA)

# Objective: protection of Apatin city, including harbor, shipyard, international ship winter shelter, customs office, and city beach







#### UNSATISFACTORY NAVIGATION CONDITIONS





2/11/2009

#### FEASIBILITY STUDY 2004-2006



Ministry for capital investments – IWT Department



Inland waterways maintenance and development agency PLOVPUT



University of Belgrade Faculty of Civil Engineering



Ministry for agriculture, forestry and water resources management – Directorate for water



Institute Jaroslav Cerni

- 1. Field investigations detailed survey of river morphology, 2 series of flow and sediment transport measurements (December 2004 and May 2005)
- 2. Hydraulic study 1D (HEC-RAS) and 2D models (FEM, RMA2)
- 3. Preliminary design

Feasibility study

Environmental impact assessment

## Pl≋vput FIELD INVESTIGATIONS

212 2212-

200 277 22 22 20 20 10 10 10 10

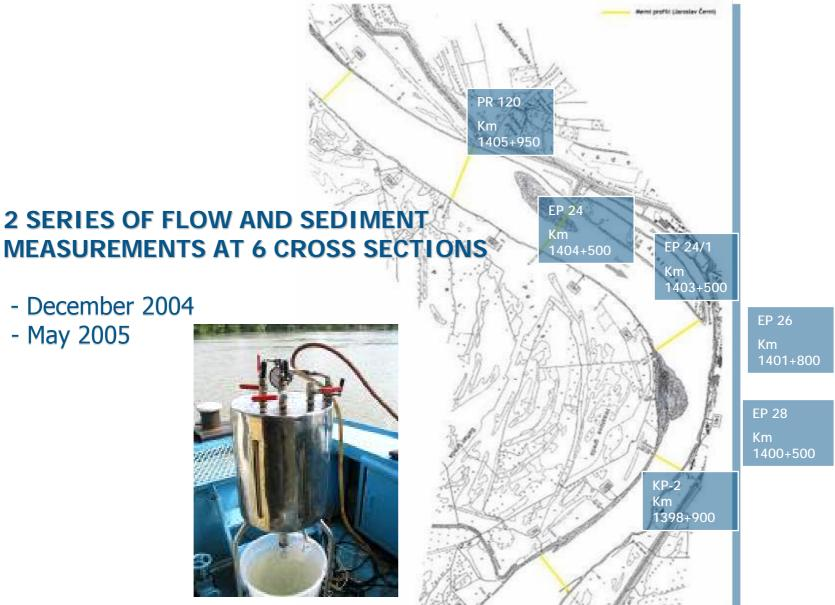


Dec. 2004 and May 2006 120 cross sections (50 m apart)

OVPU

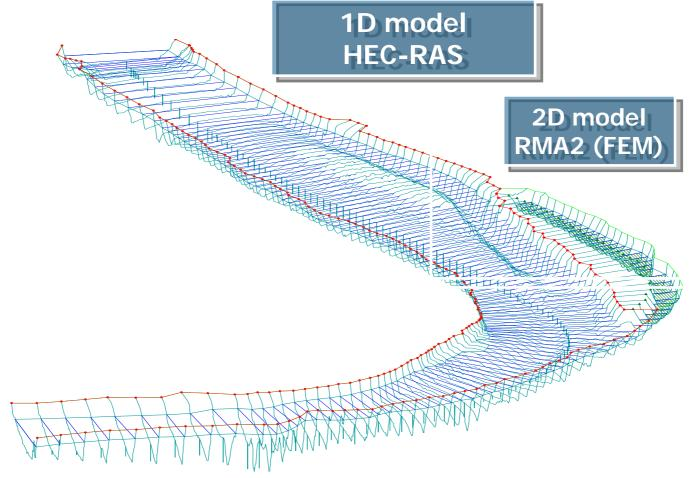


#### FIELD INVESTIGATIONS





### HYDRAULIC MODELING



• model calibration and verification (data from field campaigns)

- analysis of the present state by numerical simulations
- predictions taking into account designed river training structures



## **Design elements: layout of regulated riverbed**

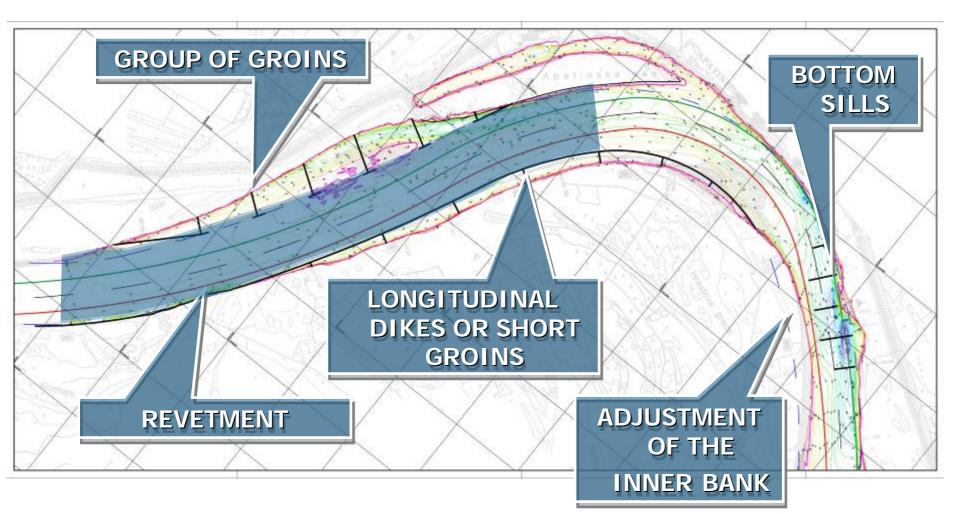
**Resulting from:** 

- previous designs and studies
- experience gained from previously regulated sections
- analysis of the present riverbed conditions
- fine-tuning with alignment of upstream/downstream sections
- recommendations of the Danube Commission (b=180 m, R<sub>min</sub>=1000m)



#### DREDGING - km1406.0 to km1402.4

b=200m, b=300m, b= 400m



#### **FUTURE ACTIONS**

